Number of Team members



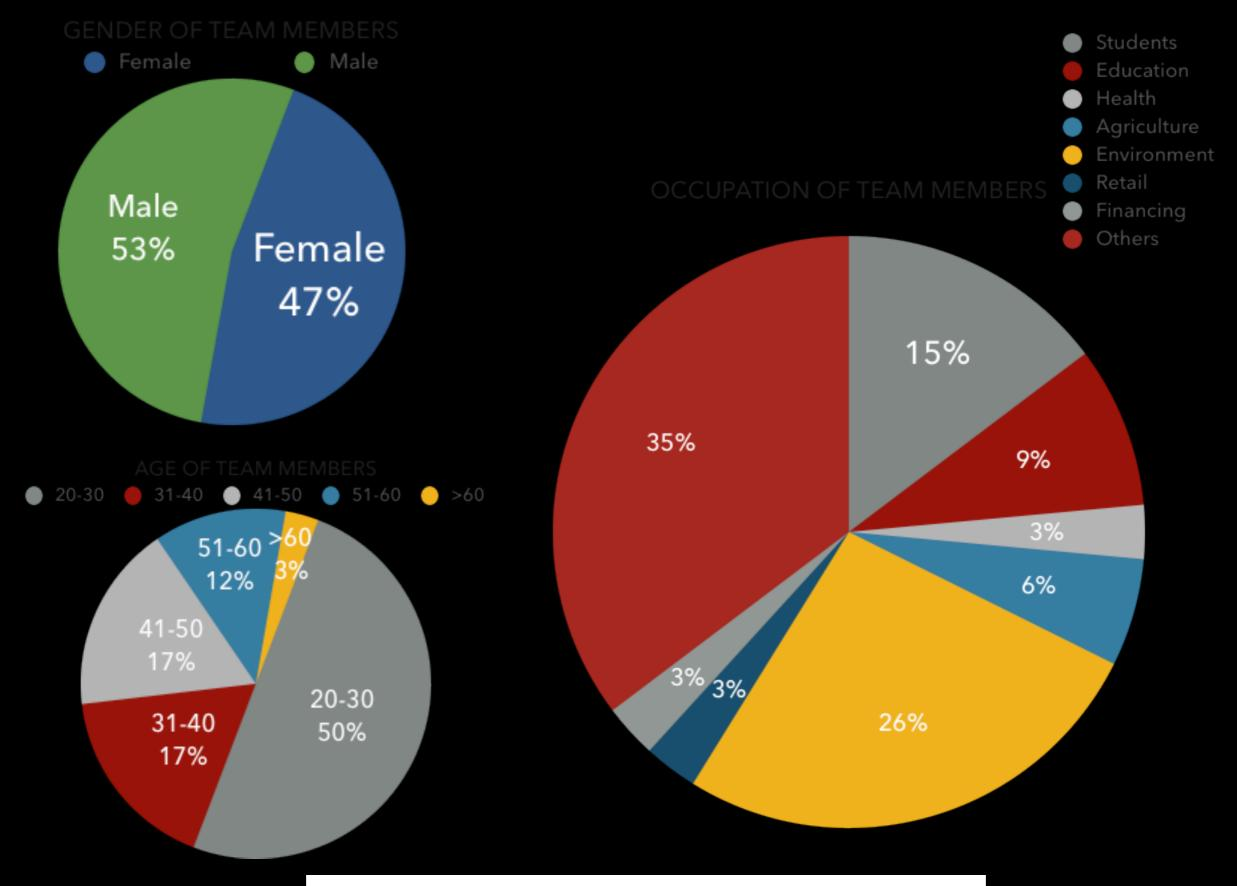


Number of surveys done

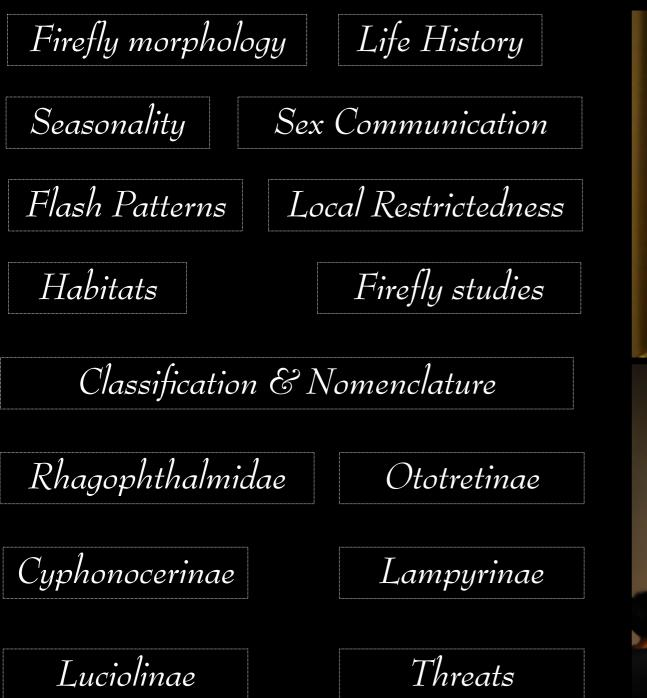


Number of surveyed site



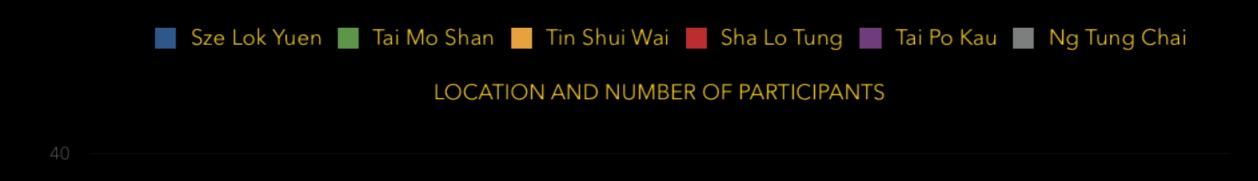


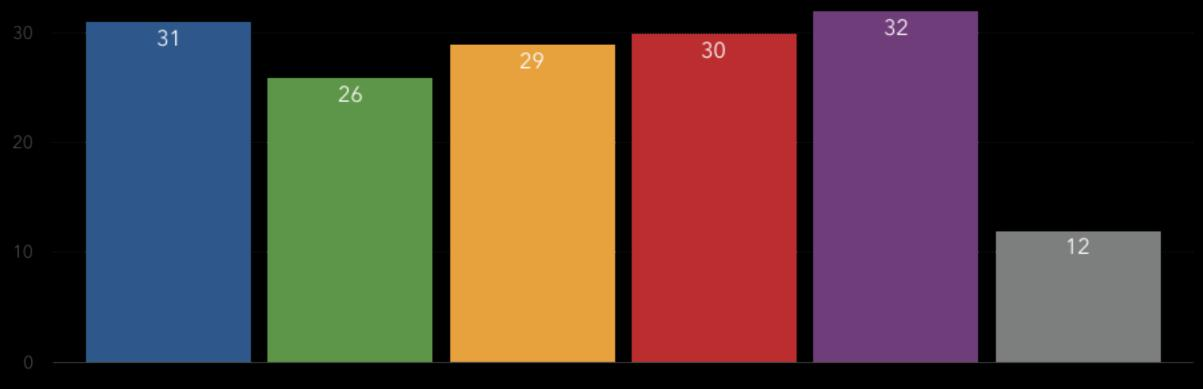
Composition of firefly survey team members





Lectures






Location

Practical Trainings - Aug to Dec 2020

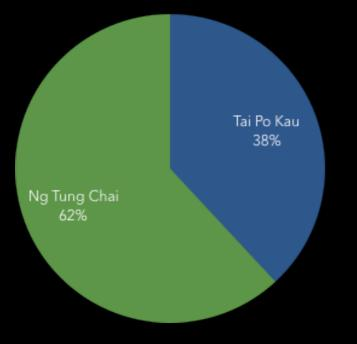












Results



Both ♂ & ♀ were not found

Looking for female Diplocladon atripennis




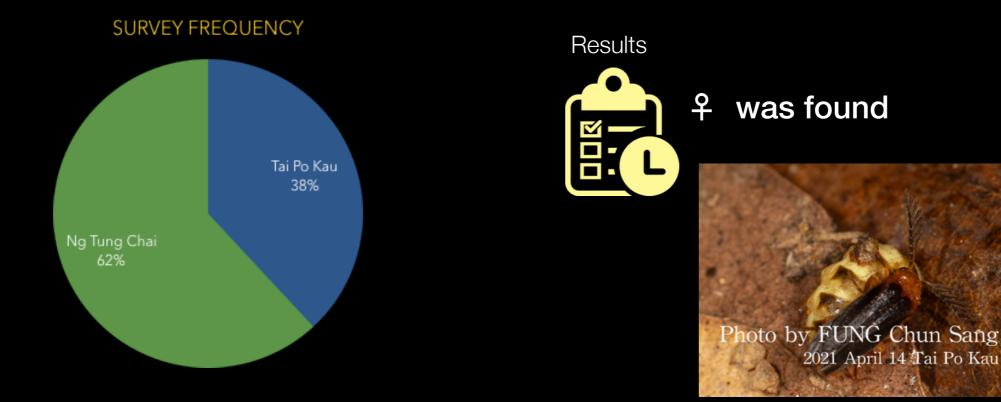
2021

Apr - May

Survey Period








Looking for female Stenocladius sp.



Tai Tong Nature Trail, Tsing Yi Nature Trail, Robin's Nest, Cloudy Hill North, Cloudy Hill South, Lan Nai Wan, Shui Long Wo, Shatin Pass, Black's Link, Mount Parker, Pak Mong, Fat Mun Ancient Path, Mui Wo





Survey Period



Results



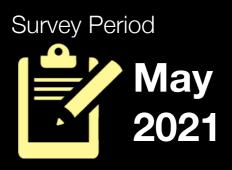
A new location record was discovered


Clarifying the range of Rhagophthalmus hiemalis



Tei Tong Tsai Country Trail, Wong Lung Hang Country Trail, Nei Lak Shan Country Trail







Results

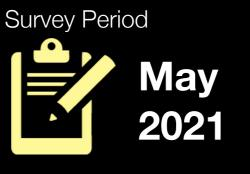


Both ♂ & ♀ were not found

Clarifying the range of Oculogryphus chenghoiyanae



No. of participants



No. of surveys done

Results



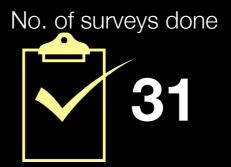
An apparently significant population reduction is detected.

Monitoring population trend of Oculogryphus chenghoiyanae









Results



A significant population reduction rate of 88% is found.

Monitoring population trend of Rhagophthalmus hiemalis







No. of surveys done



Results



Surveying new sites (Smaller Islands)

New location records for Stenocladius bicoloripes New location records for Pyrocoelia lunata

> New flight period record of Luciola nr. nicollieri

New record of predation of Lamprigera taimoshana by a harvestmen

Two probably undescribed firefly species

> New location records for Aquatica leii

New location records for Vesta sinuata

> New location records for Stenocladius sp.

Other findings